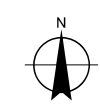


NAD83 BLOCK	BC ALBERS		GEOGRAPHIC	
	Easting	Northing	Latitude	Longitude
F4	1068378	474972	49° 17' 13.2"	125° 03' 39.3"

Alberni Valley Community Forest K2D















Safety Overview Map



1:25,000

Licensee: Alberni Valley Community Forest Corporation
 Forest Region: Coast
 Forest District: South Island
 Reference Map: 92F024, 025, 026, F035, 036
 Datum: NAD 83
 Projection: BC Albers
 Drafted: June 17, 2015

By: 

-  Blasting Circle
-  Steep Grade Section
-  Block, Clear Cut
-  Block, Partial Cut
-  Block, Existing
-  WTRA
-  Park
-  CommFor
-  Highway
-  Road, existing
-  Recreation Trails
-  Road, Reactivation
-  Road, New
-  Watercourse

Steep Grade Section:
 Friesen Main
 0+040 to 0+110, and
 0+210 to 0+340